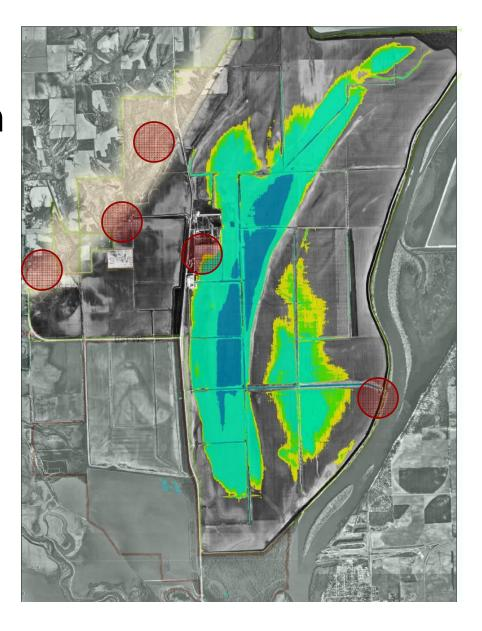
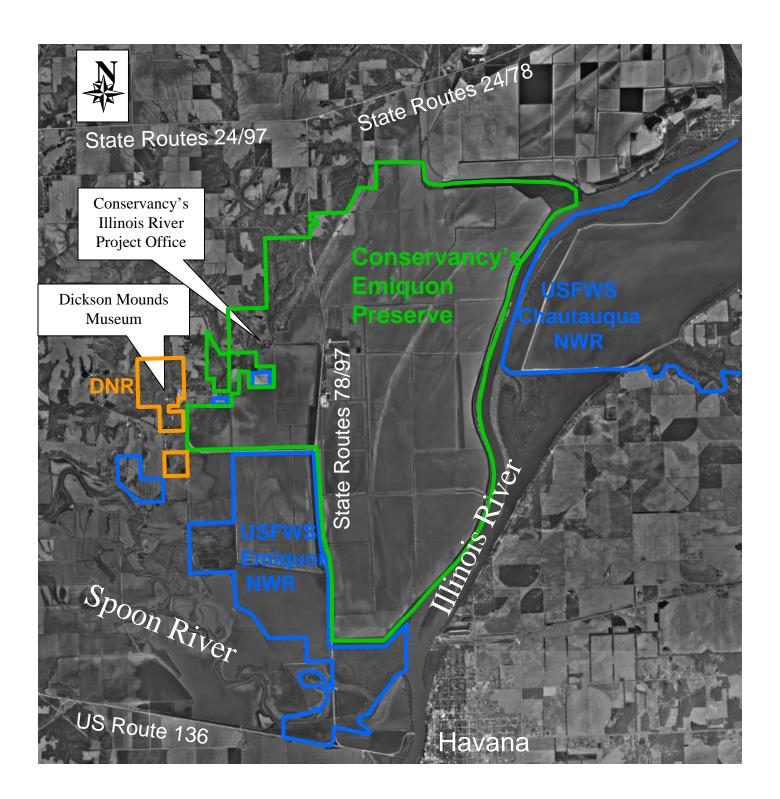
# Emiquon Preserve Visitor Use Master Plan





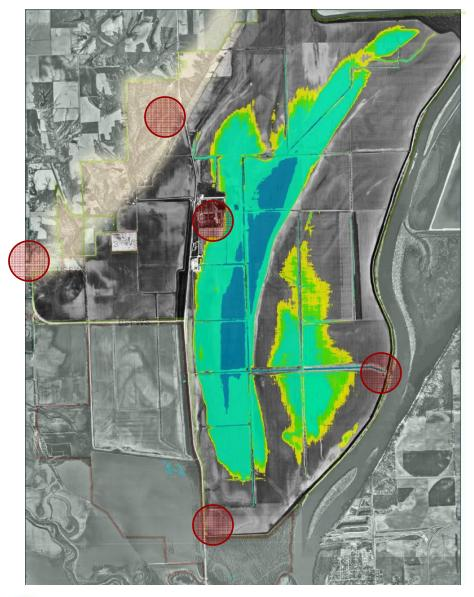






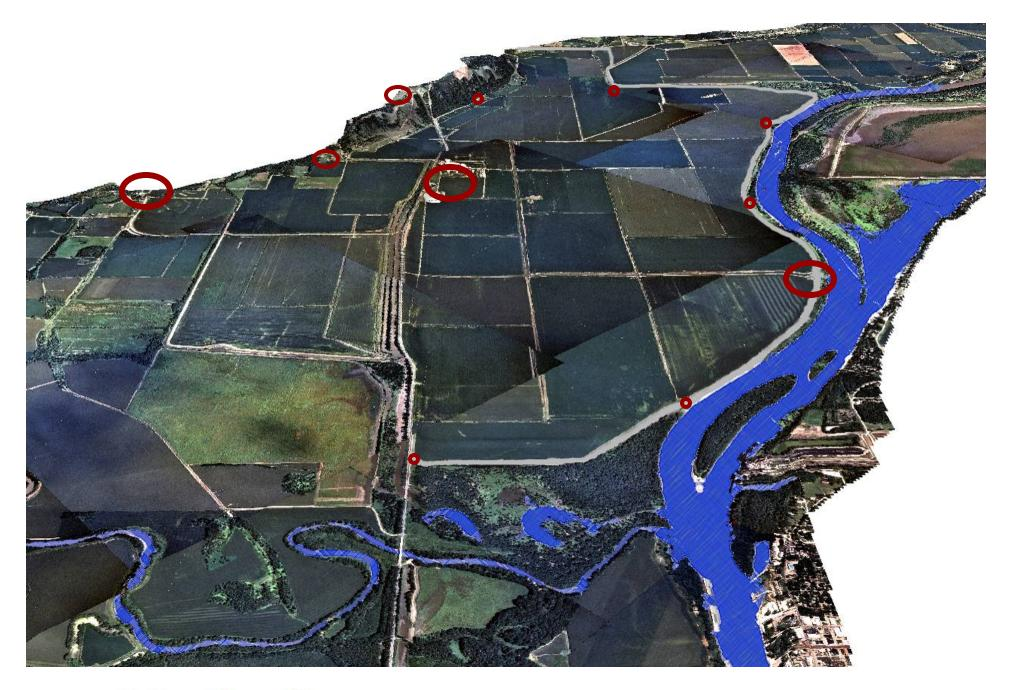


# Emiquon Preserve Visitor Use Master Plan













## Access Site Scale




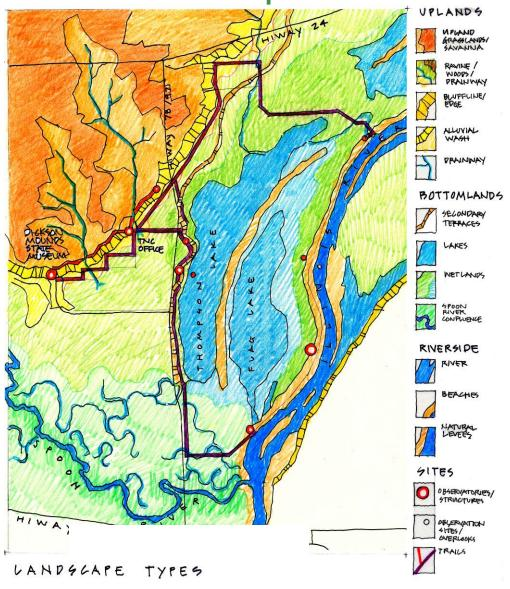




## Two Powerful Narratives for Emiquon

- Natural and Physical Resources
  - Long, Layered Human History









# Access – Visitor Experiences

#### Type Activity/Interest Area Experience Goal

#### Casual/Passerby

Recognition

Rest area / Rest room Other primary interest (fairs/shows/family)

#### **Curious**

Informal

Education

Spoon River Festival

**Vacation Travelers** 

Lincoln Sites
Dickson Mounds

#### **Committed**

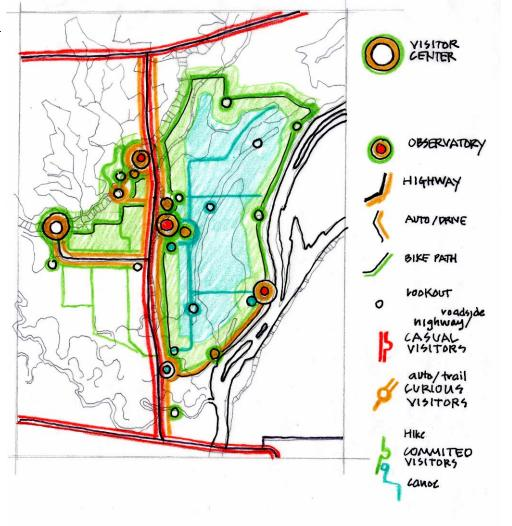
Programmed Hunting/Fishing

Wildlife Observation

Hikers/Bikers

History

and Informal Education







## Visitor Use Master Plan

#### **Main Areas**

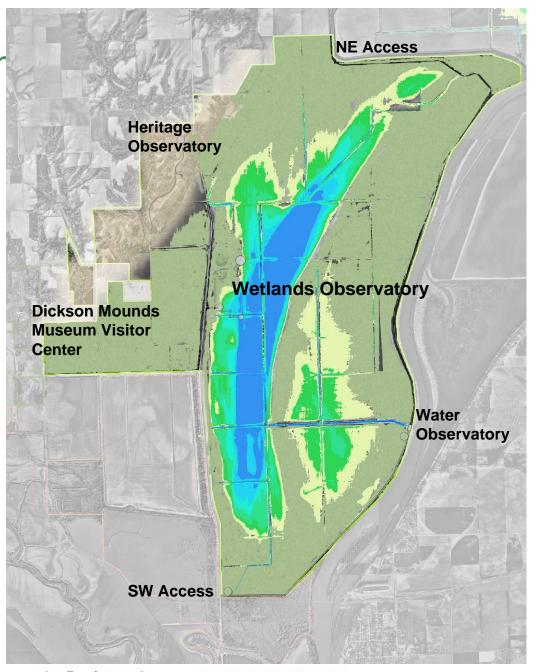
- Dickson Mounds
   Museum Visitor Center
- Water Observatory (water control structure)
- Wetlands Observatory
- Heritage Observatory

## **Secondary Areas**

- South West Parking
- North East Parking







The Office of Terry Harkness

Environmental Planning Solutions Inc.

## Dickson Mounds Museum Visitor Center

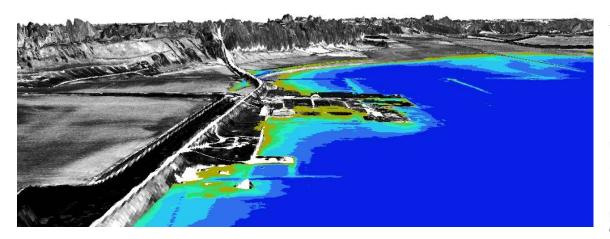


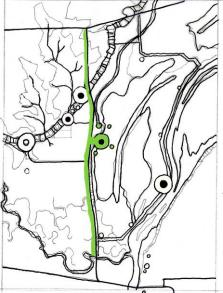
Dickson Mounds plans to transform first floor of the Museum into an area visitor center.





## Wetlands / Bottomlands Observatory





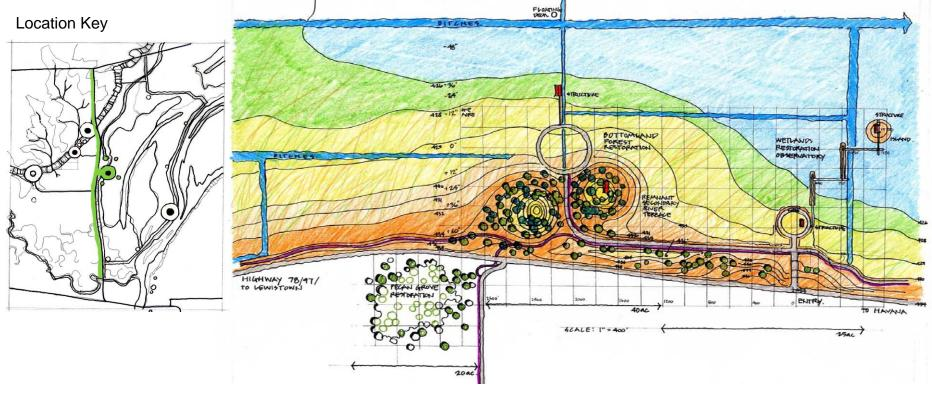








Wetlands / Bottomlands Observatory

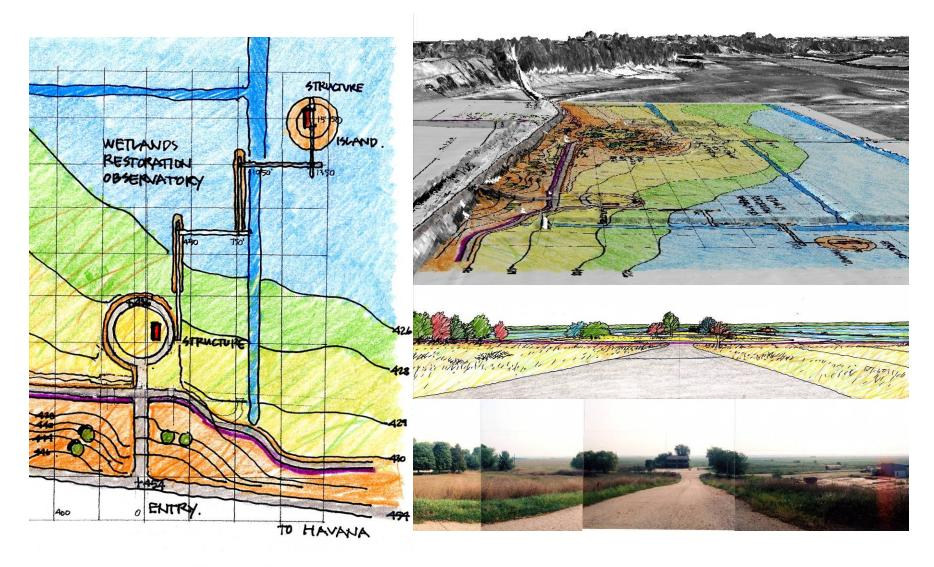


- Wetland dock system allows visitors to get out into the wetland to view normal water level changes.
- Parking Circles allow ample parking for families, school groups and tour busses.





## Wetland Observatory



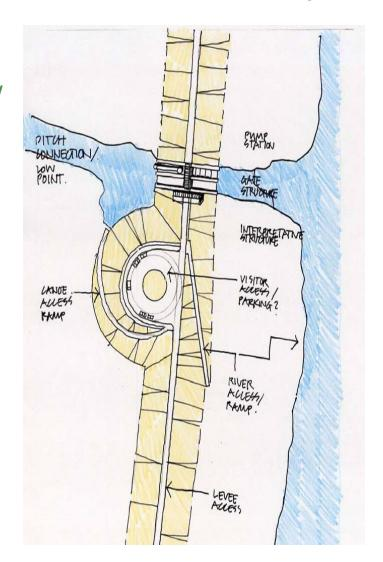


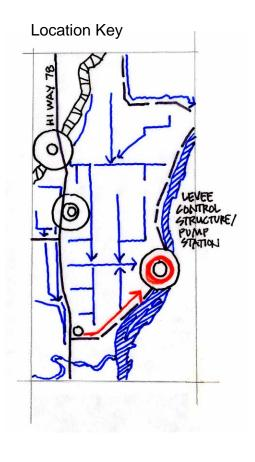


# Control Structure Observatory

Control Structure
Observatory will allow

- Vehicle access to water control structure
- Limited Parking
- Wetland Canoe access
- Possible Illinois river
   Canoe access



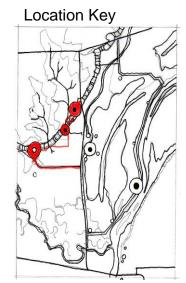






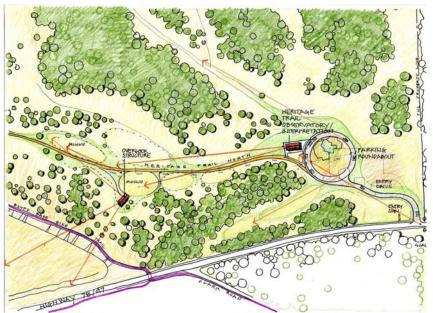
## Heritage Observatory

- •Heritage observatory will allow panoramic view of Emiquon from observation structure as shown below
- •The Heritage trail will follow around the burial mounds allowing for Native American stories to be told.





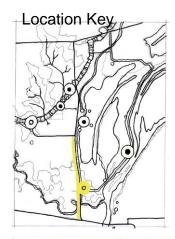






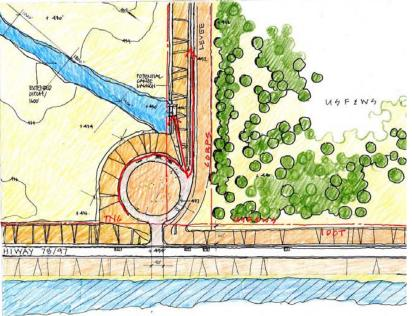


## Levee Access Points



#### S.W. Parking

- Will allow parking directly off of 97/78 at levee.
- Provides access to south end of levee trail.
- Allow for parking prior to construction of control structure.
- Allow for canoe access.







#### N.E Parking

- •Will allow parking at north end of Levee Trail
- •Both lots allow for drop off points and pick up points for the 8 mile levee trail.



